

IN THE UNITED STATES DISTRICT COURT FOR THE DISTRICT OF NEW MEXICO

06 DEC 13 PM 2:41

CLEEK-SANTA FE

UNITED STATES OF AMERICA, for Itself and as Trustee for the Zuni Indian Tribe, Navajo Nation and Ramah Band of Navajos and STATE OF NEW MEXICO, ex rel. STATE

No. 01cv00072-BB-ACE

Plaintiff's,

and

ENGINEER.

ZUNI INDIAN TRIBE, NAVAJO NATION,

Plaintiffs in Intervention.

٧.

STATE OF NEW MEXICO COMMISSIONER OF PUBLIC LANDS,

and

A & R PRODUCTIONS, et al.,

Defendants.

ZUNI RIVER BASIN ADJUDICATION

Sub-areas 1, 2, and 3 excluding Ramah

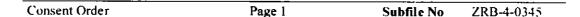
Subfile No: ZRB-4-0345

CONSENT ORDER

The Court, having considered the agreement between the Plaintiffs, the United States of America ("United States") and the State of New Mexico ex rel. State Engineer ("State"), and:

RICO MOTOR COMPANY

("Defendant") concerning the Defendant's right(s) to use the public waters of the Zuni River Stream System, Sub-areas 1, 2, and 3 excluding Ramah, as set forth below FINDS:





1. The Court has jurisdiction over the United States, the State, the Defendant and the subject matter of this suit.

2. As evidenced by the parties' signatures below, the United States, the State, and the Defendant are in agreement concerning all elements of the right(s) of the Defendant set forth in paragraph 4 of this Consent Order to divert and use the public waters of the Zuni River Stream System, Sub-areas 1, 2, and 3 excluding Ramah. This Consent Order and the parties' respective signatures below evidence the entire agreement between the United States, the State, and the Defendant regarding the elements of the water right(s) adjudicated by this Consent Order.

3. There is no just reason to delay entry of this Consent Order as a final judgment as between the United States, the State, and the Defendant regarding the elements of the claims of the Defendant adjudicated by this Consent Order.

4. The right(s) of the Defendant to divert and use the public waters of the Zuni River Stream System, Sub-areas 1, 2, and 3 excluding Ramah, is as set forth below:

POND

Map Label: 3C-2-SP016

Purpose of Use: LIVESTOCK

Priority Date: 1/1/1920

Source of Water: Surface Runoff

Point of Diversion: Not Applicable

Amount of Water:

Depth (ft): 6.0

Surface Area (sq.ft): 10,700

Storage Impoundment Volume (ac-ft): 0.884

Consent Order Page 2 Subfile No ZRB-4-0345

Pond Location: As shown on Hydrographic Survey Map 3C-2

S. 34 T. 13N R. 15W 1/4, 1/16, 1/64: SE NW NE

X(ft): 2.550,525 **Y(ft):** 1.569,821

New Mexico State Plane Coordinate System, West Zone, NAD 1983

Dam height (if greater than 9 ft):

POND

Map Label: 3C-2-SP017

Purpose of Use: LIVESTOCK

Priority Date: 1/1/1920

Source of Water: Surface Runoff

Point of Diversion: Not Applicable

Amount of Water:

Depth (ft): 4.0

Surface Area (sq.ft): 1,873

Storage Impoundment Volume (ac-ft): 0.103

Pond Location: As shown on Hydrographic Survey Map 3C-2

S. 34 T. 13N R. 15W 1/4, 1/16, 1/64: SE NE NW

X(ft): 2,551,668 **Y(ft)**: 1,569,567

New Mexico State Plane Coordinate System, West Zone, NAD 1983

Dam height (if greater than 9 ft):

POND

Map Label: 3C-2-SP025

Purpose of Use: LIVESTOCK

Priority Date: 1/1/1920

Source of Water: Surface Runoff

Point of Diversion: Not Applicable

Amount of Water:

Depth (ft): 4.0

Surface Area (sq.ft): 3,601

Storage Impoundment Volume (ac-ft): 0.198

Pond Location: As shown on Hydrographic Survey Map 3C-2

S. 34 T. 13N R. 15W 1/4, 1/16, 1/64: SE SE SW

X(ft): 2,551,451 **Y(ft):** 1,567,589

New Mexico State Plane Coordinate System, West Zone, NAD 1983

Dam height (if greater than 9 ft):

POND

Map Label: 3C-2-SP026

Purpose of Use: LIVESTOCK

Priority Date: 1/1/1988

Source of Water: Surface Runoff

Point of Diversion: Not Applicable

Amount of Water:

Depth (ft): 2.5

Surface Area (sq.ft): 4,294

Storage Impoundment Volume (ac-ft): 0.148

Pond Location: As shown on Hydrographic Survey Map 3C-2

S. 34 T. 13N R. 15W 1/4, 1/16, 1/64: NE SW NE

X(ft): 2.550,977 **Y(ft):** 1.571,347

New Mexico State Plane Coordinate System, West Zone, NAD 1983

Dam height (if greater than 9 ft):

POND

Map Label:

3C-2-SP027

Purpose of Use:

LIVESTOCK

Priority Date:

1/1/1988

Source of Water:

Surface Runoff

Point of Diversion: Not Applicable

Amount of Water:

Depth (ft): 2.0

Surface Area (sq.ft): 802

Storage Impoundment Volume (ac-ft): 0.022

Pond Location: As shown on Hydrographic Survey Map 3C-2

S. 34 T. 13N R. 15W 1/4, 1/16, 1/64: NE SE NE

X(ft): 2.552.304

Y(ft): 1,571,254

New Mexico State Plane Coordinate System, West Zone, NAD 1983

Dam height (if greater than 9 ft):

WELL

Map Label:

3C-2-W010

OSE File No:

G 1241

Priority Date:

5/16/2001

Purpose of Use:

72-12-1 LIVESTOCK

Well Location:

As shown on Hydrographic Survey Map 3C-2

S. 34 T. 13N R. 15W

1/4, 1/16, 1/64: NE SW SE

X (ft): 2,550,506

Y (ft): 1,570,650

New Mexico State Plane Coordinate System, West Zone, NAD 1983

Amount of Water (ac-ft per annum): Historical beneficial use not to exceed 0.7 ac-ft per annum;

WELL

Map Label: 3C-2-W012

OSE File No: None

Priority Date: 1/1/1920

Purpose of Use: LIVESTOCK

Well Location: As shown on Hydrographic Survey Map 3C-2

S. 34 T. 13N R. 15W 1/4, 1/16, 1/64: NE SW SE

X (ft): 2,550,498 **Y (ft):** 1,570,607

New Mexico State Plane Coordinate System, West Zone, NAD 1983

Amount of Water (ac-ft per annum): 0.448

- 5. Defendant has no right to divert and use the public waters of the Zuni River Stream System, Sub-areas 1, 2, and 3 excluding Ramah, except as set forth in this Consent Order and other orders entered by this Court in this cause.
- 6. The Defendant, and Defendant's successors, representatives, heirs and assigns, should be enjoined from any diversion or use of the public waters of the Zuni River Stream System, Sub-areas 1, 2, and 3 excluding Ramah, except in strict accordance with this Consent Order and other orders of the Court in this cause.
- 7. The water right(s) described herein, if any, are adjudicated as between the United States, the State, and the Defendant, subject to the right of any other water right claimant with standing to object prior to the entry of a final decree.

IT IS THEREFORE ORDERED that the right(s) of the Defendant to divert and use the public waters of the Zuni River Stream System, Sub-areas 1, 2, and 3 excluding Ramah, are adjudicated as set forth herein, as between the United States, the State, and

Consent Order Page 6 Subfile No ZRB-4-0345

the Defendant. The Defendant, and Defendant's successors, representatives, heirs and assigns, are hereby enjoined from any diversion or use of the public waters of the Zuni River Stream System, Sub-areas 1, 2, and 3 excluding Ramah, except in strict accordance with this Consent Order and other orders of this Court in this cause. The Court enters this Consent Order as a partial final judgment, binding on the United States, the State, and the Defendant as to the elements of Defendant's water right(s) set forth herein, subject to the right of any other water right claimant with standing to object prior to the entry of a final decree, and subject to the terms of the final decree in this proceeding.

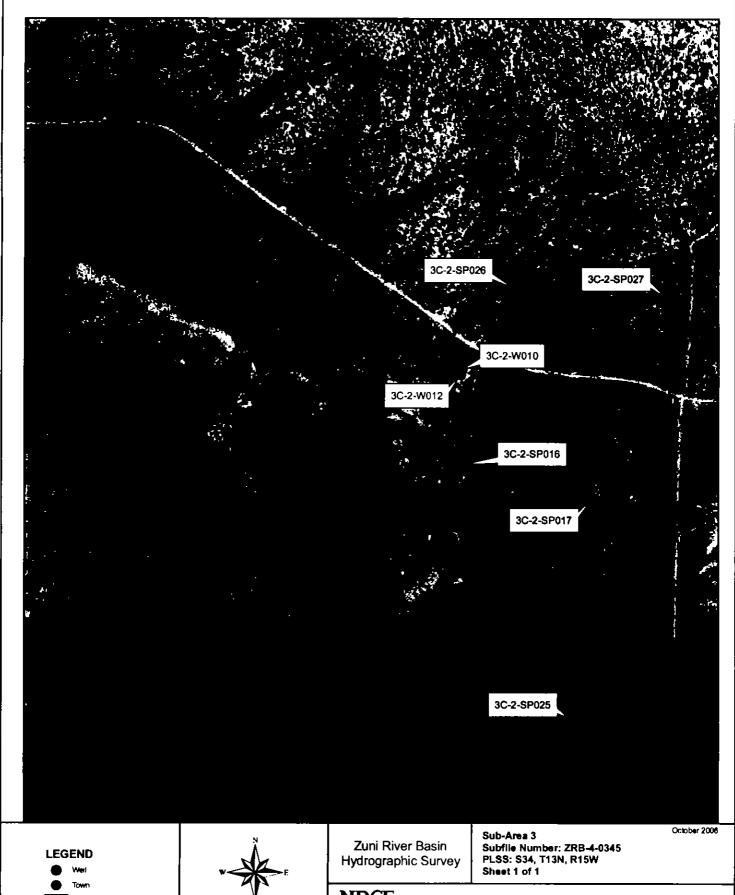
UNITED STATES DISTRICT JUDGE

Recommended for approval:

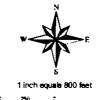
SPECIAL MASTER

ADDRESS:

COUNSEL FOR THE DEFENDANT (IF REPRESENTED):	
	DATE
COUNSEL FOR THE UNITED STATES: BRADLEY S. BRIDGEWATER U.S. Department of Justice 1961 Stout Street – 8th Floor Denver, CO 80294 (303) 844-1359	DATE.
COUNSEL FOR THE STATE OF NEW MEXICO EDWARD C. BAGLEY Special Assistant Attorney General Office of the State Engineer P.O. Box 25102 Santa Fe, NM 87504 (505) 827-6150	EX REL. STATE ENGINEER: C 7 6 DATE



Stock Pond Besir Boundary Sub-Area Boundary Section Boundary





Natural Resources Consulting Engineers, Inc.

Fort Collins, CO Oakland, CA Asmara, ERITREA Project Manager: L. Niel Allen, P.E., Ph D.