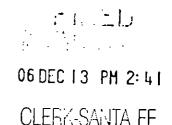
IN THE UNITED STATES DISTRICT COURT FOR THE DISTRICT OF NEW MEXICO



UNITED STATES OF AMERICA, for Itself and as Trustee for the Zuni Indian Tribe, Navajo Nation and Ramah Band of Navajos and STATE OF NEW MEXICO, ex rel. STATE ENGINEER,

Plaintiffs,

and

ZUNI INDIAN TRIBE, NAVAJO NATION,

Plaintiffs in Intervention,

٧.

STATE OF NEW MEXICO COMMISSIONER OF PUBLIC LANDS, and

A & R PRODUCTIONS, et al.,

Defendants.

No. 01cv00072-BB-ACE

ZUNI RIVER BASIN ADJUDICATION

Sub-areas 1, 2, and 3 excluding Ramah

Subfile No: ZRB-4-0278

CONSENT ORDER

The Court, having considered the agreement between the Plaintiffs, the United States of America ("United States") and the State of New Mexico ex rel. State Engineer ("State"), and:

DANNY MONTOYA & LINDA PEDERSEN

("Defendant") concerning the Defendant's right(s) to use the public waters of the Zuni River Stream System, Sub-areas 1, 2 and 3 excluding Ramah, as set forth below FINDS:





- 1. The Court has jurisdiction over the United States, the State, the Defendant and the subject matter of this suit.
- 2. As evidenced by the parties' signatures below, the United States, the State, and the Defendant are in agreement concerning all elements of the right(s) of the Defendant set forth in paragraph 4 of this Consent Order to divert and use the public waters of the Zuni River Stream System, Sub-areas 1, 2, and 3 excluding Ramah. This Consent Order and the parties' respective signatures below evidence the entire agreement between the United States, the State, and the Defendant regarding the elements of the water right(s) adjudicated by this Consent Order.
- 3. There is no just reason to delay entry of this Consent Order as a final judgment as between the United States, the State, and the Defendant regarding the elements of the claims of the Defendant adjudicated by this Consent Order.
- 4. The right(s) of the Defendant to divert and use the public waters of the Zuni River Stream System, Sub-areas 1, 2, and 3 excluding Ramah, is as set forth below:

WELL

Map Label:

3B-4-W002

OSE File No:

G 1160

Priority Date:

10/5/2000

Purpose of Use:

72-12-1 DOMESTIC

Well Location:

As shown on Hydrographic Survey Map 3B-4

S. 2 T. 11N R. 16W

1/4, 1/16, 1/64: SE

SE NE

X (ft): 2,527,723

Y (ft): 1,531,787

New Mexico State Plane Coordinate System, West Zone, NAD 1983

Amount of Water (ac-ft per annum): Historical beneficial use not to exceed 0.7 ac-ft per annum;

- 5. Defendant has no right to divert and use the public waters of the Zuni River Stream System. Sub-areas 1, 2, and 3 excluding Ramah, except as set forth in this Consent Order and other orders entered by this Court in this cause.
- 6. The Defendant, and Defendant's successors, representatives, heirs and assigns, should be enjoined from any diversion or use of the public waters of the Zuni River Stream System, Sub-areas 1, 2, and 3 excluding Ramah, except in strict accordance with this Consent Order and other orders of the Court in this cause.
- 7. The water right(s) described herein, if any, are adjudicated as between the United States, the State, and the Defendant, subject to the right of any other water right claimant with standing to object prior to the entry of a final decree.

IT IS THEREFORE ORDERED that the right(s) of the Defendant to divert and use the public waters of the Zuni River Stream System, Sub-areas 1, 2, and 3 excluding Ramah, are adjudicated as set forth herein, as between the United States, the State, and the Defendant. The Defendant, and Defendant's successors, representatives, heirs and assigns, are hereby enjoined from any diversion or use of the public waters of the Zuni River Stream System, Sub-areas 1, 2, and 3 excluding Ramah, except in strict accordance with this Consent Order and other orders of this Court in this cause. The Court enters this Consent Order as a partial final judgment, binding on the United States, the State, and the Defendant as to the elements of Defendant's water right(s) set forth herein, subject to the right of any other water right claimant with standing to object prior to the entry of a final decree, and subject to the terms of the final decree in this proceeding.

Consent Order Page 3 Subfile No: ZRB-4-0278

BRUCE D. BLACK
UNITED STATES DISTRICT JUDGE

	nded for approval:			
VICKIE L	. GABIN			
SPECIAL	MASTER			
	C man	1.10		
ACCEPTED:	Vanny Montoya	11/21/06		
	Linda edersen	DATE		
•	LINDA PEDERSEN	11-21-06 DATE		
ADDRESS:	11. 61 Box 833 Gamul, Sm 873	5. 2.a. Ps	Timber ONE	PANCH
	B. 1 /n 011	9)	- The Carlotte of the Carlotte	ميتن -
	James, NII 8/3	<i></i>		
COUNSEL FO	R THE DEFENDANT (IF REPRES	SENTED):		
		DATE		
Consent Order	Page 4	Subfile No:	ZRB-4-0278	

COUNSEL FOR THE UNITED STATES:

BRADILPY S. BRIDGEWATER

U.S. Department of Justice 1961 Stout Street – 8th Floor

Denver, CO 80294 (303) 844-1359 /*[]* DATE /

COUNSEL FOR THE STATE OF NEW MEXICO EX REL. STATE ENGINEER:

EDWARD C. BAGLEY


Special Assistant Attorney General

Office of the State Engineer

P.O. Box 25102

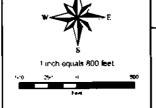
Santa Fe, NM 87504

(505) 827-6150





Section Boundary



Zuni River Basin Hydrographic Survey Sub-Area 3 Subfile Number: ZRB-4-0278 PLSS: S02, T11N, R16W Sheet 1 of 1



Natural Resources Consulting Engineers, Inc.

Fort Collins, CO Oakland, CA Asmara, ERITREA
Project Manager: L Niel Allen, P.E., Ph.D