IN THE UNITED STATES DISTRICT COURT FOR THE DISTRICT OF NEW MEXICO

UNITED STATES OF AMERICA, for Itself and as Trustee for the Zuni Indian Tribe, Navajo Nation and Ramah Band of Navajos and STATE OF NEW MEXICO, ex rel. STATE ENGINEER.

Plaintiffs,

and

ZUNUNDIAN TRIBE, NAVAJO NATION,

Plaintiffs in Intervention.

V.

STATE OF NEW MEXICO COMMISSIONER OF PUBLIC LANDS,

and

A & R PRODUCTIONS, et al.,

Defendants.

06 NOV 30 PM 4: 09

CLERK-SANTA FE

No. 01cv00072-BB-ACE

ZUNI RIVER BASIN ADJUDICATION

Sub-areas 9 and 10

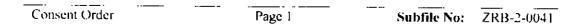
Subfile No: ZRB-2-0041

CONSENT ORDER

The Court, having considered the agreement between the Plaintiffs, the United States of America ("United States") and the State of New Mexico ex rel. State Engineer ("State"), and:

JOHN G, FEELY JR. & MARCIA MCCALL FAMILY REVOCABLE TRUST

("Defendant") concerning the Defendant's right(s) to use the public waters of the Zuni River Stream System. Sub-areas 9 and 10, as set forth below FINDS:





- 1. The Court has jurisdiction over the United States, the State, the Defendant and the subject matter of this suit.
- 2. As evidenced by the parties' signatures below, the United States, the State, and the Defendant are in agreement concerning all elements of the right(s) of the Defendant set forth in paragraph 4 of this Consent Order to divert and use the public waters of the Zuni River Stream System, Sub-areas 9 and 10. This Consent Order and the parties' respective signatures below evidence the entire agreement between the United States, the State, and the Defendant regarding the elements of the water right(s) adjudicated by this Consent Order.
- 3. There is no just reason to delay entry of this Consent Order as a final judgment as between the United States, the State, and the Defendant regarding the elements of the claims of the Defendant adjudicated by this Consent Order.
- 4. The right(s) of the Defendant to divert and use the public waters of the Zuni River Stream System. Sub-areas 9 and 10, is as set forth below:

WELL.

Map Label: 10A-1-W05

OSE File No: None

Priority Date: 1/1/1946

Purpose of Use: DOMESTIC & LIVESTOCK

Well Location: As shown on Hydrographic Survey Map 10A-1

S. 28 T. 08N R. 18W 1/4, 1/16, 1/64: SW NE NW

X (ft): 2.450,467 **Y** (ft): 1.417,421

New Mexico State Plane Coordinate System, West Zone, NAD 1983

Amount of Water (ac-ft per annum): Historical beneficial use not to exceed

2.806 acre-feet per annum:

<u>WELL</u>

Map Label: 10B-1-W01

OSE File No: None

Priority Date: 1/1/1930

Purpose of Use: LIVESTOCK

Well Location: As shown on Hydrographic Survey Map 10B-1

S. 26 T. 08N R. 18W 1/4, 1/16, 1/64: SW SE NW

X (ft): 2,461,253 **Y** (ft): 1,416,053

New Mexico State Plane Coordinate System, West Zone, NAD 1983

Amount of Water (ac-ft per annum): 1.05

STOCK POND

Map Label: 10A-1-SP08

Purpose of Use: LIVESTOCK

Priority Date: 1/1/2001

Source of Water: Well

Point of Diversion: Fills from well 10A-1-W05 (Location X(ft): 2,450,467; Y(ft):

1,417,421);

Amount of Water:

Depth (ft): 8.0

Surface Area (sq.ft): 3,358

Storage Impoundment Volume (ac-ft): 0.370

Pond Location: As shown on Hydrographic Survey Map 10A-1

S. 28 T. 08N R. 18W 1/4, 1/16, 1/64; SW NE NW

X(ft): 2,450.374 **Y(ft)**: 1.417.265

New Mexico State Plane Coordinate System, West Zone, NAD 1983

Dam height (if greater than 9 ft):

STOCK POND

Map Label: 10A-1-SP09

Purpose of Use: LIVESTOCK

Priority Date: 1/1/1950

Source of Water: Surface Runoff

Point of Diversion: Not Applicable

Amount of Water:

Depth (ft): 15.0

Surface Area (sq.ft): 31,912

Storage Impoundment Volume (ac-ft): 6.593

Pond Location: As shown on Hydrographic Survey Map 10A-1

S. 28 T. 08N R. 18W 1/4, 1/16, 1/64; NE SE SE

X(ft): 2.453,900 **Y(ft)**: 1.417,982

New Mexico State Plane Coordinate System, West Zone, NAD 1983

Dam height (if greater than 9 ft):

STOCK POND

Map Label: 10A-1-SP13

Purpose of Use: LIVESTOCK

Priority Date: 1/1/1950

Source of Water: Surface Runoff

Point of Diversion: Not Applicable

Amount of Water:

Depth (ft): 18.0

Surface Area (sq.ft): 159,609

Storage Impoundment Volume (ac-ft): 39.572

Pond Location: As shown on Hydrographic Survey Map 10A-1

S. 34 T. 08N R. 18W 1/4, 1/16, 1/64; NW NE NW

X(ft): 2,455,455 Y(ft): 1,415,203

New Mexico State Plane Coordinate System, West Zone, NAD 1983

Dam height (if greater than 9 ft):

STOCK POND

Map Label: 10B-1-SP03

Purpose of Use: LIVESTOCK

Priority Date: 1 1.1950

Source of Water: Surface Runoff

Point of Diversion: Not Applicable

Amount of Water:

Depth (ft): 12.0

Surface Area (sq.ft): 35,002

Storage Impoundment Volume (ac-ft): 5.785

Pond Location: As shown on Hydrographic Survey Map 10B-1

S. 26 T. 08N R. 18W 1/4, 1/16, 1/64; NE NE

X(ft): 2,464,260 **Y(ft)**: 1,420,427

New Mexico State Plane Coordinate System, West Zone, NAD 1983

Dam height (if greater than 9 ft):

STOCK POND

Map Label: 10B-1-SP04

Purpose of Use: LIVESTOCK

Priority Date: 1/1/1950

Source of Water: Surface Runoff

Consent Order Page 5 Subfile No: ZRB-2-0041

Point of Diversion: Not Applicable

Amount of Water:

Depth (ft): 10.0

Surface Area (sq.ft): 13.721

Storage Impoundment Volume (ac-ft): 1.890

Pond Location: As shown on Hydrographic Survey Map 10B-1

S. 26 T. 08N R. 18W 1/4, 1/16, 1/64: NW SE SW

X(ft): 2.461,163 **Y(ft)**: 1,418,158

New Mexico State Plane Coordinate System, West Zone, NAD 1983

Dam height (if greater than 9 ft):

STOCK POND

Map Label: 10B-1-SP05

Purpose of Use: LIVESTOCK

Priority Date: 1/1.1950

Source of Water: Surface Runoff

Point of Diversion: Not Applicable

Amount of Water:

Depth (ft): 10.0

Surface Area (sq.ft): 27.889

Storage Impoundment Volume (ac-ft): 3.841

Pond Location: As shown on Hydrographic Survey Map 10B-1

S. 26 T. 08N R. 18W 1/4, 1/16, 1/64: SW SE NE

X(ft): 2,461,824 **Y(ft)**: 1,416,067

New Mexico State Plane Coordinate System, West Zone, NAD 1983

Dam height (if greater than 9 ft): 10.0

- 5. Defendant has no right to divert and use the public waters of the Zuni River Stream System, Sub-areas 9 and 10, except as set forth in this Consent Order and other orders entered by this Court in this cause.
- 6. The Defendant, and Defendant's successors, representatives, heirs and assigns, should be enjoined from any diversion or use of the public waters of the Zuni River Stream System. Sub-areas 9 and 10, except in strict accordance with this Consent Order and other orders of the Court in this cause.
- 7. The water right(s) described herein, if any, are adjudicated as between the United States, the State, and the Defendant, subject to the right of any other water right claimant with standing to object prior to the entry of a final decree.

use the public waters of the Zuni River Stream System. Sub-areas 9 and 10, are adjudicated as set forth herein, as between the United States, the State, and the Defendant. The Defendant, and Defendant's successors, representatives, heirs and assigns, are hereby enjoined from any diversion or use of the public waters of the Zuni River Stream System. Sub-areas 9 and 10, except in strict accordance with this Consent Order and other orders of this Court in this cause. The Court enters this Consent Order as a partial final judgment, binding on the United States, the State, and the Defendant as to the elements of Defendant's water right(s) set forth herein, subject to the right of any other water right claimant with standing to object prior to the entry of a final decree, and subject to the terms of the final decree in this proceeding.


Consent Order	Page 7	St	ibfile No:	ZRB-2-0041

BRUCL D. BLACK
UNITED STATES DISTRICT JUDGE

Recommended for appr	oval:		
Villie L. GABIN SPECIAL MASTER			
	Ly JR. & MARCIA VOCABLE TRUST	MCCALL DATE	·
ADDRESS: 2309 C	etler are.	NE M 87106	
COUNSEL FOR THE DEFEN			
BRADLEY S. BRIDGEWAT U.S. Department of Justice 1961 Stout Street - 8th Floor Denver, CO 80294 (303) 844-1359	D STATES:	11/8/06	
Consent Order	Page 8	Subfile No: ZRB-2-004	1

Special Assistant Attorney General Office of the State Engineer P.O. Box 25102 Santa Fe. NM 87504 (505) 827-6150	EXREL. STATE ENGINEER: ///8/06 DATE


Subfile No: ZRB-2-0041



Stock Pand

Sub Area Boundary

Section Boundary

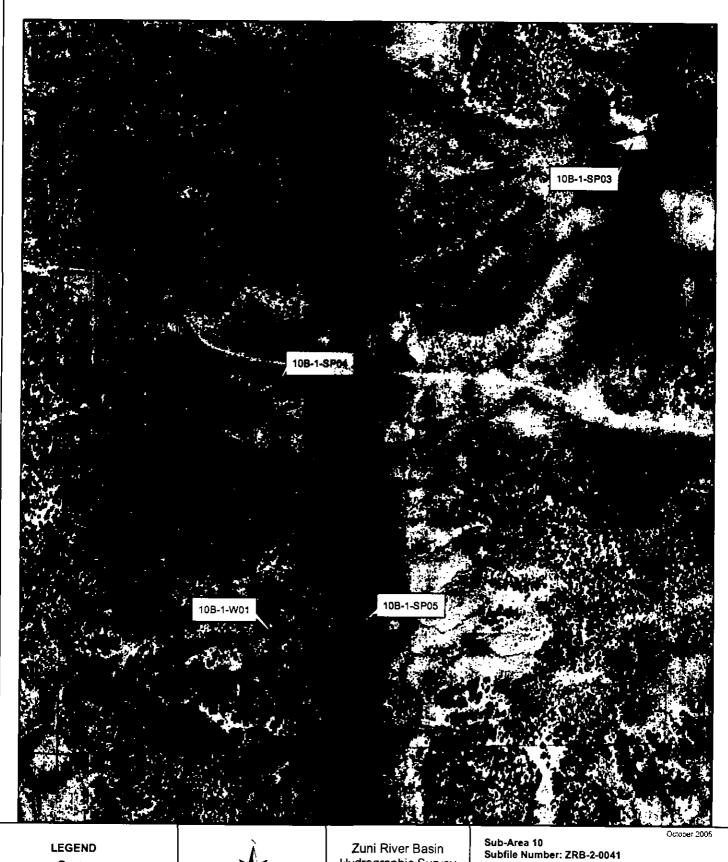


Subfile Number: ZRB-2-0041 PLSS: S28, T08N, R18W Sheet 1 of 3




Natural Resources Consulting Engineers, Inc.

Fort Collins, CO Oakland, CA Asmara, ERITREA Project Manager: L. Niel Allen, P.E., Ph.D.



Stock Pond

Sub-Area Boundary Section Boundary



Hydrographic Survey

Subfile Number: ZRB-2-0041 PLSS: S26, T08N, R18W Sheet 2 of 3



Natural Resources Consulting Engineers, Inc.

Fort Collins, CO Oakland, CA Asmara, ERITREA Project Manager: L. Niel Allen, P.E., Ph D.

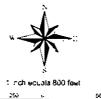


• Well

Stock Pond

Sub-Area Boundary

Section Boundary



Zuni River Basin Hydrographic Survey Sub-Area 10 Subfile Number: ZRB-2-0041 PLSS: S34, T08N, R18W Sheet 3 of 3



Natural Resources Consulting Engineers, Inc.

Fort Collins, CO Oakland, CA Asmara, ERITREA
Project Manager: L. Niel Allen. P.E., Ph.D.