

## IN THE UNITED STATES DISTRICT COURT FOR THE DISTRICT OF NEW MEXICO

UNITED STATES OF AMERICA, for Itself and as Trustee for the Zuni Indian Tribe, Navajo Nation and Ramah Band of Navajos and STATE OF NEW MEXICO, ex rel. STATE

ENGINEER,

Plaintiffs.

and

ZUNI INDIAN TRIBE, NAVAJO NATION,

Plaintiffs in Intervention,

V.

STATE OF NEW MEXICO COMMISSIONER OF PUBLIC LANDS, and

A & R PRODUCTIONS, et al.,

Defendants.

06 NOV -2 PM 4:08

CLERK-SANTA FE

No. 01ev00072-BB/WDS/ACE

ZUNI RIVER BASIN ADJUDICATION

Sub-areas 9 and 10

Subfile No: ZRB-2-0021

## **CONSENT ORDER**

The Court, having considered the agreement between the Plaintiffs, the United States of America ("United States") and the State of New Mexico ex rel. State Engineer ("State"), and:

## DARRELL H. BOGART & PATRICIA D. BOGART

("Defendant") concerning the Defendant's right(s) to use the public waters of the Zuni River Stream System, Sub-areas 9 and 10, as set forth below FINDS:





- 1. The Court has jurisdiction over the United States, the State, the Defendant and the subject matter of this suit.
- 2. As evidenced by the parties' signatures below, the United States, the State, and the Defendant are in agreement concerning all elements of the right(s) of the Defendant set forth in paragraph 4 of this Consent Order to divert and use the public waters of the Zuni River Stream System, Sub-areas 9 and 10. This Consent Order and the parties' respective signatures below evidence the entire agreement between the United States, the State, and the Defendant regarding the elements of the water right(s) adjudicated by this Consent Order.
- 3. There is no just reason to delay entry of this Consent Order as a final judgment as between the United States, the State, and the Defendant regarding the elements of the claims of the Defendant adjudicated by this Consent Order.
- 4. The right(s) of the Defendant to divert and use the public waters of the Zuni River Stream System. Sub-areas 9 and 10, is as set forth below:

#### **WELL**

**Map Label:** 10A-5-W05

**OSE File No:** G 1731

**Priority Date:** 12/31/1950

**Purpose of Use:** DOMESTIC & LIVESTOCK

**Well Location:** As shown on Hydrographic Survey Map 10A-5

S. 15 T. 05N R. 18W 1/4, 1/16, 1/64; SE SE SE

**X** (ft): 2,458,572 **Y** (ft): 1,330,699

New Mexico State Plane Coordinate System, West Zone, NAD 1983

Amount of Water (ac-ft per annum): Historical beneficial use not to exceed 1.372 acre-feet per annum;

# STOCK POND

Map Label: 10A-5-SP10

**Purpose of Use:** LIVESTOCK

**Priority Date:** 1/1/1950

Source of Water: Surface Runoff

Point of Diversion: Not Applicable

Amount of Water:

**Depth (ft): 3.0** 

Surface Area (sq.ft): 26,995

Storage Impoundment Volume (ac-ft): 1.116

**Pond Location:** As shown on Hydrographic Survey Map 10A-5

S. 15 T. 05N R. 18W 1/4, 1/16, 1/64: SE NW NW

**X(ft):** 2,456,202 **Y(ft):** 1,332,623

New Mexico State Plane Coordinate System, West Zone, NAD 1983

Dam height (if greater than 9 ft):

## STOCK POND

Map Label: 10A-5-SP11

Purpose of Use: LIVESTOCK

**Priority Date:** 1/1/1950

Source of Water: Surface Runoff

Point of Diversion: Not Applicable

Amount of Water:

**Depth (ft): 3.0** 

Surface Area (sq.ft): 45,232

Storage Impoundment Volume (ac-ft): 1.869

**Pond Location:** As shown on Hydrographic Survey Map 10A-5

S. 15 T. 05N R. 18W 1/4, 1/16, 1/64: SE SW NW

**X(ft):** 2,456,423 **Y(ft):** 1,331,512

New Mexico State Plane Coordinate System, West Zone, NAD 1983

# Dam height (if greater than 9 ft):

# STOCK POND

**Map Label:** 10A-5-SP12

Purpose of Use: LIVESTOCK

**Priority Date:** 1/1/1950

Source of Water: Surface Runoff

Point of Diversion: Not Applicable

Amount of Water:

**Depth (ft):** 4.0

Surface Area (sq.ft): 31,010

Storage Impoundment Volume (ac-ft): 1.709

Pond Location: As shown on Hydrographic Survey Map 10A-5

S. 15 T. 05N R. 18W 1/4, 1/16, 1/64: SE SW SE

**X(ft):** 2,456,883 **Y(ft):** 1,330,660

New Mexico State Plane Coordinate System, West Zone, NAD 1983

Dam height (if greater than 9 ft):

#### STOCK POND

**Map Label:** 10B-5-SP05

**Purpose of Use:** LIVESTOCK

**Priority Date:** 1/1/1930

Source of Water: Surface Runoff

Point of Diversion: Not Applicable

Amount of Water:

**Depth (ft): 2.0** 

Surface Area (sq.ft): 19,102

Storage Impoundment Volume (ac-ft): 0.526

**Pond Location:** As shown on Hydrographic Survey Map 10B-5

S. 14 T. 05N R. 18W 1/4, 1/16, 1/64: NW NW SE

**X(ft):** 2,459,651 **Y(ft):** 1,334,643

New Mexico State Plane Coordinate System, West Zone, NAD 1983

# Dam height (if greater than 9 ft):

- 5. Defendant has no right to divert and use the public waters of the Zuni River Stream System, Sub-areas 9 and 10, except as set forth in this Consent Order and other orders entered by this Court in this cause.
- 6. The Defendant, and Defendant's successors, representatives, heirs and assigns, should be enjoined from any diversion or use of the public waters of the Zuni River Stream System, Sub-areas 9 and 10, except in strict accordance with this Consent Order and other orders of the Court in this cause.
- 7. The water right(s) described herein, if any, are adjudicated as between the United States, the State, and the Defendant, subject to the right of any other water right claimant with standing to object prior to the entry of a final decree.

IT IS THEREFORE ORDERED that the right(s) of the Defendant to divert and use the public waters of the Zuni River Stream System, Sub-areas 9 and 10, are adjudicated as set forth herein, as between the United States, the State, and the

Defendant. The Defendant, and Defendant's successors, representatives, heirs and

assigns, are hereby enjoined from any diversion or use of the public waters of the Zuni River Stream System, Sub-areas 9 and 10, except in strict accordance with this Consent Order and other orders of this Court in this cause. The Court enters this Consent Order as a partial final judgment, binding on the United States, the State, and the Defendant as to the elements of Defendant's water right(s) set forth herein, subject to the right of any other water right claimant with standing to object prior to the entry of a final decree, and subject to the terms of the final decree in this proceeding.

UNITED STATES DISTRICT JUDGE


Recommended for approval:

Velic L. Grain VICKIE L. GABIN SPECIAL MASTER

ADDRESS: PO BOX 698
FENCE LAKENH 87315

COUNSEL FOR THE DEFENDANT (IF REPRESENTED):	
DATE	
COUNSEL FOR THE UNITED STATES:  BRADLEY S. BRADGEWATER U.S. Department of Justice 999 18th St., Suite 945 North Denver, CO 80202 (303) 312-7318	
Special Assistant Attorney General Office of the State Engineer P.O. Box 25102 Santa Fe, NM 87504 (505) 827-6150	

Subfile No: ZRB-2-0021



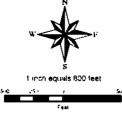
W

■ Te

Stock Pond

Sub Area Boundary

Section Boundary




Zuni River Basin Hydrographic Survey Sub-Area 10 Subfile Number: ZRB-2-0021 PLSS: S15, T05N, R18W Sheet 1 of 2



# Natural Resources Consulting Engineers, Inc.


Fort Collins, CO Oakland, CA Asmara, ERITREA
Project Manager: L. Niel Allen, P.E., Ph.D.



Stock Pond

Sub Area Boundary

Section Boundary



Hydrographic Survey

Subfile Number: ZRB-2-0021 PLSS: S14, T05N, R18W Sheet 2 of 2

# Natural Resources Consulting Engineers, Inc.

Fort Collins, CO Oakland, CA Asmara, ERITREA Project Manager: L. Niel Allen, P.E., Ph.D.