IN THE UNITED STATES DISTRICT COURT FOR THE DISTRICT OF NEW MEXICO



SEP 2 0 2006

UNITED STATES OF AMERICA, for Itself and as Trustee for the Zuni Indian Tribe, Navajo Nation and Ramah Band of Navajos and STATE OF NEW MEXICO, ex rel. STATE ENGINEER,

Plaintiffs,

and

ZUNI INDIAN TRIBE, NAVAJO NATION,

Plaintiffs in Intervention.

٧.

STATE OF NEW MEXICO COMMISSIONER OF PUBLIC LANDS,

and

A & R PRODUCTIONS, et al..

Defendants.

MATTHEW J. DYKMAN CLERK

No. 01cv00072-BB/WDS/ACE

ZUNI RIVER BASIN ADJUDICATION

Sub-area 7

Subfile No: ZRB-3-0072

CONSENT ORDER

The Court, having considered the agreement between the Plaintiffs, the United States of America ("United States") and the State of New Mexico ex rel. State Engineer ("State"), and:

PHILIP HAMMON

("Defendant") concerning the Defendant's right(s) to use the public waters of the Zuni River Stream System, Sub-area 7, as set forth below FINDS:



Consent Order Page 1 Subfile No ZRB-3-0072

- The Court has jurisdiction over the United States, the State, the Defendant 1. and the subject matter of this suit.
- 2. As evidenced by the parties' signatures below, the United States, the State, and the Defendant are in agreement concerning all elements of the right(s) of the Defendant set forth in paragraph 4 of this Consent Order to divert and use the public waters of the Zuni River Stream System, Sub-area 7. This Consent Order and the parties' respective signatures below evidence the entire agreement between the United States, the State, and the Defendant regarding the elements of the water right(s) adjudicated by this Consent Order.
- 3. There is no just reason to delay entry of this Consent Order as a final judgment as between the United States, the State, and the Defendant regarding the elements of the claims of the Defendant adjudicated by this Consent Order.
- 4. The right(s) of the Defendant to divert and use the public waters of the Zuni River Stream System, Sub-area 7, is as set forth below:

<u>WELL</u>

Map Label:

 $7\Lambda - 3 - W11$

OSE File No:

G 1479

Priority Date:

5/22/2003

Purpose of Use:

72-12-1.1 DOMESTIC

Well Location:

As shown on Hydrographic Survey Map 7A-3

S. 15 T. 08N R. 16W

1/4, 1/16, 1/64: SE

NE NW

X (ft): 2,521,674

Y (ft): 1,427,595

New Mexico State Plane Coordinate System, West Zone, NAD 1983

Amount of Water (ac-ft per annum): Historical beneficial use not to exceed 0.7

acre-feet per annum;


- 5. Defendant has no right to divert and use the public waters of the Zuni River Stream System. Sub-areas 7, except as set forth in this Consent Order and other orders entered by this Court in this cause.
- 6. The Defendant, and Defendant's successors, representatives, heirs and assigns, should be enjoined from any diversion or use of the public waters of the Zuni River Stream System, Sub-areas 7, except in strict accordance with this Consent Order and other orders of the Court in this cause.
- 7. The water right(s) described herein, if any, are adjudicated as between the United States, the State, and the Defendant, subject to the right of any other water right claimant with standing to object prior to the entry of a final decree.

IT IS THEREFORE ORDERED that the right(s) of the Defendant to divert and use the public waters of the Zuni River Stream System, Sub-areas 7, are adjudicated as set forth herein, as between the United States, the State, and the Defendant. The Defendant, and Defendant's successors, representatives, heirs and assigns, are hereby enjoined from any diversion or use of the public waters of the Zuni River Stream System, Sub-areas 7, except in strict accordance with this Consent Order and other orders of this Court in this cause. The Court enters this Consent Order as a partial final judgment, binding on the United States, the State, and the Defendant as to the elements of Defendant's water right(s) set forth herein, subject to the right of any other water right claimant with standing to object prior to the entry of a final decree, and subject to the terms of the final decree in this proceeding.

BRUCE D. BLACK
UNITED STATES DISTRICT JUDGE

		======================================
Recomm	ended for approval:	
	ich Habin	
-	L. GABIN	
	L MASTER	
7. 2 2 2 2		
ACCEPTED:	PHILIP HAMMON	5,27,06 DATE
ADDRESS:	HC CL BOV :	2028
ADDRESS.	Runch NM 8	020
	Runch NM 8	7321
COUNSEL FO	R THE DEFENDANT (IF REPR	ESENTED):
		DATE
COUNSEL FO	R THE UNITED STATES:	<i>,</i> /
1/20		/ /
Dell 1	Bult	3/24/11/2
BRADUEY S. I	BRIDGEWATER	3/24/01 DATE/
U.S. Departmen		,
1961 Stout Stre		
Denver, CO 80		
(303) 844-1359)	
		

COUNSELFOR THE STATE OF NEW MEXICO EX REL. STATE ENGINEER: Special Assistant Attorney General Office of the State Engineer P.O. Box 25102 Santa Fe. NM 87504 (505) 827-6150




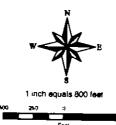






Stock Pond





Zuni River Basin Hydrographic Survey



Natural Resources Consulting Engineers, Inc.

Fort Collins, CO Oakland, CA Asmara, ERITREA Project Manager: L. Niel Allen, P.E., Ph.D.