IN THE UNITED STATES DISTRICT COURT FOR THE DISTRICT OF NEW MEXICO

UNITED STATES OF AMERICA, for Itself and as Trustee for the Zuni Indian Tribe, Navajo Nation and Ramah Band of Navajos and STATE OF NEW MEXICO, ex rel. STATE ENGINEER.

Plaintiffs.

and

ZUNI INDIAN TRIBE, NAVAJO NATION.

Plaintiffs in Intervention,

V.

STATE OF NEW MEXICO COMMISSIONER OF PUBLIC LANDS,

and

A & R PRODUCTIONS, et al..

Defendants.

No. 01cv00072-BB/WDS/ACE

ZUNI RIVER BASIN ADJUDICATION

Sub-areas 9 and 10

Subfile No: ZRB-2-0018

CONSENT ORDER

The Court, having considered the agreement between the Plaintiffs, the United States of America ("United States") and the State of New Mexico ex rei. State Engineer ("State"), and:

MEDIA A. BELL & CHERYL ANN BRADLEY

("Defendant") concerning the Defendant's right(s) to use the public waters of the Zuni River Stream System, Sub-areas 9 and 10, as set forth below FINDS:

Consent Order	Page I	_	Subfile No:	



- 1. The Court has jurisdiction over the United States, the State, the Defendant and the subject matter of this suit.
- 2. As evidenced by the parties' signatures below, the United States, the State, and the Defendant are in agreement concerning all elements of the right(s) of the Defendant set forth in paragraph 4 of this Consent Order to divert and use the public waters of the Zuni River Stream System, Sub-areas 9 and 10. This Consent Order and the parties' respective signatures below evidence the entire agreement between the United States, the State, and the Defendant regarding the elements of the water right(s) adjudicated by this Consent Order.
- 3. There is no just reason to delay entry of this Consent Order as a final judgment as between the United States, the State, and the Defendant regarding the elements of the claims of the Defendant adjudicated by this Consent Order.
- 4. The right(s) of the Defendant to divert and use the public waters of the Zuni River Stream System, Sub-areas 9 and 10, is as set forth below:

WELL

Map Label:

10B-5-W26

OSE File No:

None

Priority Date:

3/13/1994

Purpose of Use:

LIVESTOCK

Well Location:

As shown on Hydrographic Survey Map 10B-5

S. 29 T. 05N R. 17W

17W 1/4, 1/16, 1/64: NE

SE NW

X (ft): 2.478.782

Y (ft): 1,323.483

New Mexico State Plane Coordinate System, West Zone, NAD 1983

Amount of Water (ac-ft per annum):

STOCK POND

Map Label: 10B-5-SP41

Purpose of Use: LIVESTOCK

Priority Date: 1/1/1972

Source of Water: Surface Runoff

Point of Diversion: Not Applicable

Amount of Water:

Depth (ft): 8.0

Surface Area (sq.ft): 13,440

Storage Impoundment Volume (ac-ft): 1.481

Pond Location: As shown on Hydrographic Survey Map 10B-5

S. 29 T. 05N R. 17W 1/4, 1/16, 1/64; NL SE NE

X(ft): 2,479,090 **Y(ft)**: 1,323,563

New Mexico State Plane Coordinate System, West Zone, NAD 1983

Dam height (if greater than 9 ft):

STOCK POND

Map Label: 10B-5-SP42

Purpose of Use: LIVESTOCK

Priority Date: 1/1/1972

Source of Water: Surface Runoff

Point of Diversion: Not Applicable

Amount of Water:

Depth (ft): 3.0

Surface Area (sq.ft): 37.595

Storage Impoundment Volume (ac-ft): 1.553

Pond Location: As shown on Hydrographic Survey Map 10B-5

S. 28 T. 05N R. 17W 1/4, 1/16, 1/64: NW NE SE

X(ft): 2,482,450 **Y(ft):** 1,323,838

New Mexico State Plane Coordinate System, West Zone, NAD 1983

Dam height (if greater than 9 ft):

STOCK POND

Map Label: 10C-5-SP37

Purpose of Use: LIVESTOCK

Priority Date: 1/1/1972

Source of Water: Surface Runoff

Point of Diversion: Not Applicable

Amount of Water:

Depth (ft): 3.0

Surface Area (sq.ft): 5.053

Storage Impoundment Volume (ac-ft): 0.209

Pond Location: As shown on Hydrographic Survey Map 10C-5

S. 26 T. 05N R. 17W 1/4.1/16.1/64: NW NW NW

X(ft): 2,490,963 Y(ft): 1,324,390

New Mexico State Plane Coordinate System, West Zone, NAD 1983

Dam height (if greater than 9 ft): 12.0

STOCK POND

Map Label: 10C-5-SP38

Purpose of Use: LIVESTOCK

Priority Date: 1/1/1972

Source of Water: Surface Runoff

Point of Diversion: Not Applicable

Amount of Water:

Depth (ft): 4.0

Surface Area (sq.ft): 9.742

Storage Impoundment Volume (ac-ft): 0.537

Pond Location: As shown on Hydrographic Survey Map. 10C-5

S. 26 T. 05N R. 17W 1/4, 1/16, 1/64: NW NE NW

X(ft): 2,491.806 **Y(ft):** 1,324,242

New Mexico State Plane Coordinate System, West Zone, NAD 1983

Dam height (if greater than 9 ft): 10.0

STOCK POND

Map Label: 10C-5-SP39

LIVESTOCK Purpose of Use:

Priority Date: 1/1/1972

Source of Water: Surface Runoff

Point of Diversion: Not Applicable

Amount of Water:

Depth (ft): 4.0

Surface Area (sq.ft): 5.571

Storage Impoundment Volume (ac-ft): 0.307

Pond Location: As shown on Hydrographic Survey Map. 10C-5

1/4, 1/16, 1/64: NE NW NW S. 26 T. 05N R. 17W

Y(ft): 1.324,115 X(ft): 2,493,281

New Mexico State Plane Coordinate System, West Zone, NAD 1983

Dam height (if greater than 9 ft):

- 5. Defendant has no right to divert and use the public waters of the Zuni River Stream System. Sub-areas 9 and 10, except as set forth in this Consent Order and other orders entered by this Court in this cause.
- 6. The Defendant, and Defendant's successors, representatives, heirs and assigns, should be enjoined from any diversion or use of the public waters of the Zuni River Stream System. Sub-areas 9 and 10, except in strict accordance with this Consent Order and other orders of the Court in this cause.
- 7. The water right(s) described herein, if any, are adjudicated as between the United States, the State, and the Defendant, subject to the right of any other water right claimant with standing to object prior to the entry of a final decree.


IT IS THEREFORF ORDERED that the right(s) of the Defendant to divert and use the public waters of the Zuni River Stream System. Sub-areas 9 and 10, are adjudicated as set forth herein, as between the United States, the State, and the Defendant. The Defendant, and Defendant's successors, representatives, heirs and assigns, are hereby enjoined from any diversion or use of the public waters of the Zuni River Stream System. Sub-areas 9 and 10, except in strict accordance with this Consent Order and other orders of this Court in this cause. The Court enters this Consent Order as a partial final judgment, binding on the United States, the State, and the Defendant as to the elements of Defendant's water right(s) set forth herein, subject to the right of any other water right claimant with standing to object prior to the entry of a final decree, and subject to the terms of the final decree in this proceeding.

Consent Order	Page 6	Subfile No:	ZRR-2-0018	
Consein Order	i age o	CHIDING . NO.	7 1017 2 00710	

BRUCE D. BLACK
UNITED STATES DISTRICT JUDGE

	ended for approval:			
VICKIE	L. GABIN MASTER			
АССЕРТЕD:	Madia L. MEDIA A. BELL &	Ball Lung CHERVI. AND	Andred DATE	-05-66
ADDRESS:	RO. Boy Fonce &	726 Poly, N.	<u>M. 87</u> 315	
COUNSEL FO	R THE DEFENDAN	ST (IF REPRESE	NTED): DATL	
Bell 1.	BRIDGEWATER nt of Justice uite 945 North 202	ATES:	4/5/2006_ DAIT/	
Consent Order		Page 7	Subfile No: Z	RB-2-0018

Special Assistant Attorney General Office of the State Engineer P.O. Box 25102 Santa Fe, NM 87504 (505) 827-6150	V MEXICO EX RI	EL. STATE ENG 4/5 C/- DATE	



____ Stock Pond

Sub-Area Boundary

Section Boundary

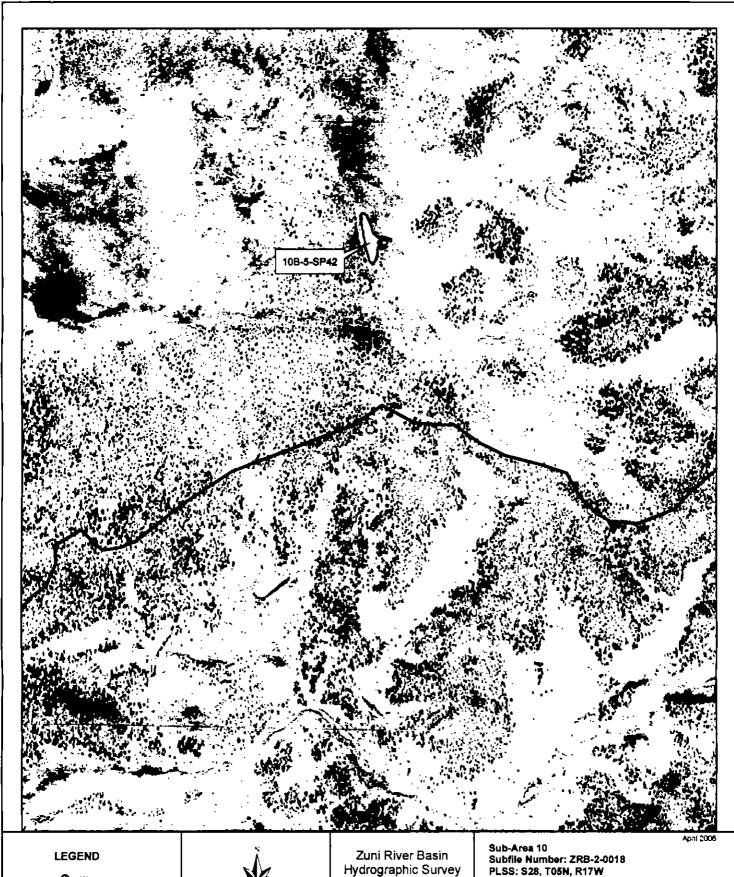


Subfile Number: ZRB-2-0018 PLSS: S29, T05N, R17W Sheet 1 of 3

NRCE'

Natural Resources Consulting Engineers, Inc.

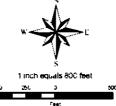
Asmara, ERITREA Fort Collins, CO Oakland, CA Project Manager L. Niel Allen, P.E., Ph.D.



Stock Pond

Sub Area Boundary

Section Boundary



Sub-Area 10 Subfile Number: ZRB-2-0018 PLSS: S28, T05N, R17W Sheet 2 of 3

Natural Resources Consulting Engineers, Inc.

Fort Collins, CO Oakland, CA Asmara, ERITREA Project Manager: L. Niel Allen, P.E., Ph.D.

