IN THE UNITED STATES DISTRICT COURT FOR THE DISTRICT OF NEW MEXICO

UNITED STATES OF AMERICA, for Itself and as Trustee for the Zuni Indian Tribe, Navajo Nation and Ramah Band of Navajos and STATE OF NEW MEXICO, ex rel. STATE

Plaintiffs,

and

ENGINEER.

ZUNI INDIAN TRIBE, NAVAJO NATION,

Plaintiffs in Intervention,

v.

STATE OF NEW MEXICO COMMISSIONER OF PUBLIC LANDS.

and

A & R PRODUCTIONS, et al.,

Defendants.

No. 01cv00072-BB/WDS/ACE

ZUNI RIVER BASIN ADJUDICATION

Sub-area 7

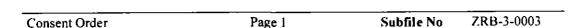
Subfile No: ZRB-3-0003

CONSENT ORDER

The Court, having considered the agreement between the Plaintiffs, the United States of America ("United States") and the State of New Mexico ex rel. State Engineer ("State"), and:

TYGR ARTEMIS

("Defendant") concerning the Defendant's right(s) to use the public waters of the Zuni River Stream System, Sub-area 7, as set forth below FINDS:





- ١. The Court has jurisdiction over the United States, the State, the Defendant and the subject matter of this suit.
- 2. As evidenced by the parties' signatures below, the United States, the State, and the Defendant are in agreement concerning all elements of the right(s) of the Defendant set forth in paragraph 4 of this Consent Order to divert and use the public waters of the Zuni River Stream System, Sub-area 7. This Consent Order and the parties' respective signatures below evidence the entire agreement between the United States, the State, and the Defendant regarding the elements of the water right(s) adjudicated by this Consent Order.
- 3. There is no just reason to delay entry of this Consent Order as a final judgment as between the United States, the State, and the Defendant regarding the elements of the claims of the Defendant adjudicated by this Consent Order.
- 4. The right(s) of the Defendant to divert and use the public waters of the Zuni River Stream System, Sub-area 7, is as set forth below:

STOCK POND

Map Label:

7A-8-SP21

Purpose of Use:

Livestock

Priority Date:

1/1/1972

Source of Water:

Surface Runoff

Point of Diversion: Not Applicable

Amount of Water:

Depth (ft): 3.0

Surface Area (sq.ft): 6,447

Storage Impoundment Volume (ac-ft): 0.266

Pond Location: As shown on Hydrographic Survey Map 7A-8

S. 22 T. 05N R. 16W 1/4, 1/16, 1/64: NW SW SE

X(ft): 2,517,589 **Y(ft):** 1,327,517

New Mexico State Plane Coordinate System. West Zone. NAD 1983

Dam height (if greater than 9 ft):

STOCK POND

Map Label: 7A-8-SP22

Purpose of Use: Livestock

Priority Date: 1/1/1972

Source of Water: Surface Runoff

Point of Diversion: Not Applicable

Amount of Water:

Depth (ft): 6.0

Surface Area (sq.ft): 17,569

Storage Impoundment Volume (ac-ft): 1.452

Pond Location: As shown on Hydrographic Survey Map 7A-8

S. 22 T. 05N R. 16W 1/4, 1/16, 1/64: NW SW SE

X(ft): 2,517,523 **Y(ft):** 1,327,336

New Mexico State Plane Coordinate System, West Zone, NAD 1983

Dam height (if greater than 9 ft):

- 5. Defendant has no right to divert and use the public waters of the Zuni River Stream System, Sub-areas 7, except as set forth in this Consent Order and other orders entered by this Court in this cause.
- 6. The Defendant, and Defendant's successors, representatives, heirs and assigns, should be enjoined from any diversion or use of the public waters of the Zuni River Stream System, Sub-areas 7, except in strict accordance with this Consent Order

Consent Order Page 3 Subfile No ZRB-3-0003

and other orders of the Court in this cause.

7. The water right(s) described herein, if any, are adjudicated as between the United States, the State, and the Defendant, subject to the right of any other water right claimant with standing to object prior to the entry of a final decree.

IT IS THEREFORE ORDERED that the right(s) of the Defendant to divert and use the public waters of the Zuni River Stream System, Sub-areas 7, are adjudicated as set forth herein, as between the United States, the State, and the Defendant. The Defendant, and Defendant's successors, representatives, heirs and assigns, are hereby enjoined from any diversion or use of the public waters of the Zuni River Stream System. Sub-areas 7, except in strict accordance with this Consent Order and other orders of this Court in this cause. The Court enters this Consent Order as a partial final judgment, binding on the United States, the State, and the Defendant as to the elements of Defendant's water right(s) set forth herein, subject to the right of any other water right claimant with standing to object prior to the entry of a final decree, and subject to the terms of the final decree in this proceeding.

BRUCE D. BLACK

UNITED STATES DISTRICT JUDGE

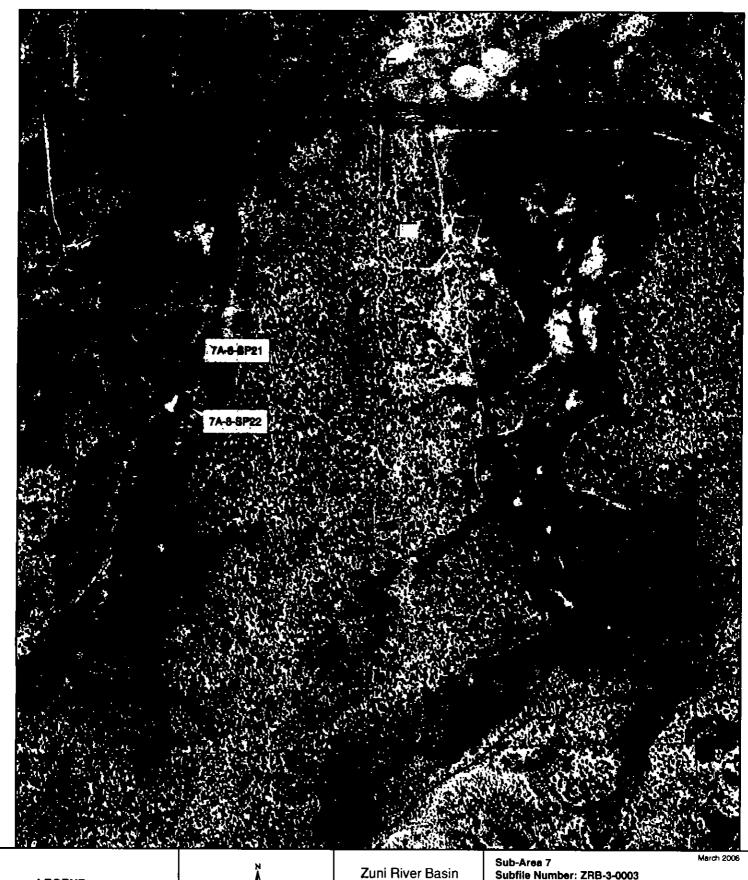
Recommended for approval:

Vichie L. Datos

VICKIE L. GABIN

SPECIAL MASTER

ACCEPTED:	TYOR ANTEMIS	5/30/06 DATE
ADDRESS:	Shadow Canyon Ra PO Box 678	
COUNSEL FOR THE DEFENDANT (IF REPRESENTED):		
		DATE
Sall le	et - 8 th Floor	3/04/06 DATE
21	2 7504	EL. STATE ENGINEER: 1/17/06 DATE



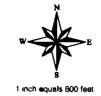


V

Stock Pond

Sub-Area Boundary

Section Boundary



Zuni River Basin Hydrographic Survey Sub-Area 7 Subfile Number: ZRB-3-0003 PLSS: S22, T05N, R16W Sheet 1 of 1



Natural Resources Consulting Engineers, Inc.

Fort Collins, CO Oakland, CA Asmara, ERITREA
Project Manager: L. Niel Allen, P.E., Ph.D.