# IN THE UNITED STATES DISTRICT COURT FOR THE DISTRICT OF NEW MEXICO

UNITED STATES OF AMERICA, for Itself and as Trustee for the Zuni Indian Tribe, Navajo Nation and Ramah Band of Navajos and STATE OF NEW MEXICO, ex rel. STATE ENGINEER,

Plaintiffs.

and

ZUNI INDIAN TRIBE, NAVAJO NATION,

Plaintiffs in Intervention.

٧.

STATE OF NEW MEXICO COMMISSIONER OF PUBLIC LANDS, and

A & R PRODUCTIONS, et al.,

Defendants.

COMPRES EN 2:51

ZRB-2-0058

No. 01cv00072-BB/DWD/ACE

ZUNI RIVER BASIN ADJUDICATION

Sub-areas 9 and 10

Subfile No: ZRB-2-0058

#### **CONSENT ORDER**

The Court, having considered the agreement between the Plaintitfs, the United States of America ("United States") and the State of New Mexico ex rel. State Engineer ("State"), and:

#### **ALBERTO LANDAVAZO**

("Defendant") concerning the Defendant's right(s) to use the public waters of the Zuni River Stream System, Sub-areas 9 and 10, as set forth below FINDS:

Consent Order Page 1 Subfile No:

<...o

- 1. The Court has jurisdiction over the United States, the State, the Defendant and the subject matter of this suit.
- As evidenced by the parties' signatures below, the United States, the State. and the Defendant are in agreement concerning all elements of the right(s) of the Defendant set forth in paragraph 4 of this Consent Order to divert and use the public waters of the Zuni River Stream System, Sub-areas 9 and 10. This Consent Order and the parties' respective signatures below evidence the entire agreement between the United States, the State, and the Defendant regarding the elements of the water right(s) adjudicated by this Consent Order.
- 3. There is no just reason to delay entry of this Consent Order as a final judgment as between the United States, the State, and the Defendant regarding the elements of the claims of the Defendant adjudicated by this Consent Order.
- 4. The right(s) of the Defendant to divert and use the public waters of the Zuni River Stream System, Sub-areas 9 and 10, is as set forth below:

#### STOCK POND

Map Label:

10B-2-SP21

Purpose of Use:

Livestock

**Priority Date:** 

1/1/1972

Source of Water:

Surface Runoff

Point of Diversion: Not Applicable

Amount of Water:

**Depth (ft): 2.0** 

Surface Area (sq.ft): 15,342

Storage Impoundment Volume (ac-ft): 0.423

Subfile No: ZRB-2-0058

Pond Location: As shown on Hydrographic Survey Map 10B-2

S. 28 T. 07N R. 17W 1/4, 1/16, 1/64: SW NW NE

**X(ft):** 2,480,985 **Y(ft):** 1,385,569

New Mexico State Plane Coordinate System, West Zone, NAD 1983

#### Dam height (if greater than 9 ft):

#### STOCK POND

Map Label: 10B-2-SP22

Purpose of Use: Livestock

Priority Date: 1/1/1972

Source of Water: Surface Runoff

Point of Diversion: Not Applicable

Amount of Water:

**Depth (ft):** 6.0

Surface Area (sq.ft): 31,299

Storage Impoundment Volume (ac-ft): 2.587

Pond Location: As shown on Hydrographic Survey Map 10B-2

S. 28 T. 07N R. 17W 1/4, 1/16, 1/64: NW SE SE

**X(ft):** 2,482,428 **Y(ft):** 1,386,308

New Mexico State Plane Coordinate System, West Zone, NAD 1983

Dam height (if greater than 9 ft):

#### STOCK POND

**Map Label:** 10B-3-SP08

Purpose of Use: Livestock

**Priority Date:** 1/1/1972

Source of Water: Surface Runoff

Point of Diversion: Not Applicable

Amount of Water:

Depth (ft): 7.0

Surface Area (sq.ft): 37,443

Storage Impoundment Volume (ac-ft): 3.610

Pond Location: As shown on Hydrographic Survey Map 10B-3

S. 8 T. 06N R. 17W 1/4, 1/16, 1/64: SW NW SE

**X(ft):** 2,475,812 **Y(ft):** 1,368,604

New Mexico State Plane Coordinate System, West Zone, NAD 1983

Dam height (if greater than 9 ft):

#### **STOCK POND**

Map Label: 10B-3-SP09

Purpose of Use: Livestock

**Priority Date:** 1/1/1972

Source of Water: Surface Runoff

Point of Diversion: Not Applicable

Amount of Water:

**Depth (ft): 2.0** 

Surface Area (sq.ft): 15,922

Storage Impoundment Volume (ac-ft): 0.439

Pond Location: As shown on Hydrographic Survey Map 10B-3

S. 9 T. 06N R. 17W 1/4, 1/16, 1/64: NW SW NE

**X(ft):** 2,480,774 **Y(ft):** 1,370,651

New Mexico State Plane Coordinate System, West Zone, NAD 1983

Dam height (if greater than 9 ft):

#### STOCK POND

**Map Label:** 10B-3-SP10

Purpose of Use: Livestock

**Priority Date:** 1/1/1972

Source of Water: Surface Runoff

Point of Diversion: Not Applicable

Amount of Water:

**Depth (ft): 4.0** 

Surface Area (sq.ft): 9,003

Storage Impoundment Volume (ac-ft): 0.496

Pond Location: As shown on Hydrographic Survey Map 10B-3

S. 9 T. 06N R. 17W 1/4, 1/16, 1/64: NW SW NE

**X(ft):** 2,481,026 **Y(ft):** 1,370,757

New Mexico State Plane Coordinate System, West Zone, NAD 1983

#### Dam height (if greater than 9 ft):

- 5. Defendant has no right to divert and use the public waters of the Zuni River Stream System, Sub-areas 9 and 10, except as set forth in this Consent Order and other orders entered by this Court in this cause.
- 6. The Defendant, and Defendant's successors, representatives, heirs and assigns, should be enjoined from any diversion or use of the public waters of the Zuni River Stream System. Sub-areas 9 and 10, except in strict accordance with this Consent Order and other orders of the Court in this cause.
- 7. The water right(s) described herein, if any, are adjudicated as between the United States, the State, and the Defendant, subject to the right of any other water right claimant with standing to object prior to the entry of a final decree.

IT IS THEREFORE ORDERED that the right(s) of the Defendant to divert and use the public waters of the Zuni River Stream System. Sub-areas 9 and 10, are adjudicated as set forth herein, as between the United States, the State, and the Defendant. The Defendant, and Defendant's successors, representatives, heirs and assigns, are hereby enjoined from any diversion or use of the public waters of the Zuni River Stream System, Sub-areas 9 and 10, except in strict accordance with this Consent Order and other orders of this Court in this cause. The Court enters this Consent Order as a partial final judgment, binding on the United States, the State, and the Defendant as to the elements of Defendant's water right(s) set forth herein, subject to the right of any other water right claimant with standing to object prior to the entry of a final decree, and subject to the terms of the final decree in this proceeding.

BRUCE D. BLACK

UNITED STATES DISTRICT JUDGE

Subfile No:

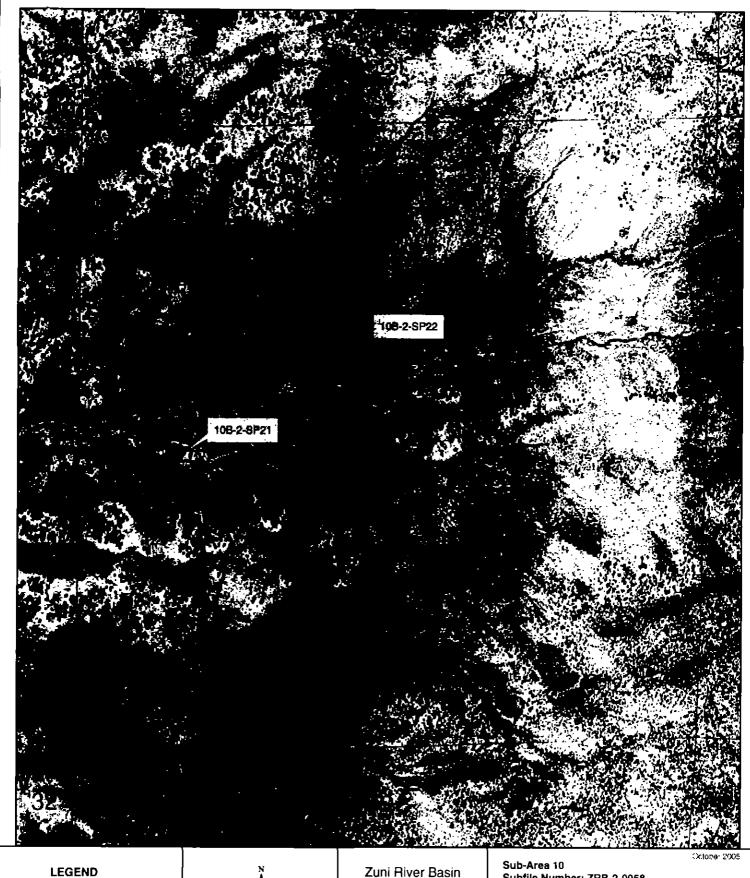
ZRB-2-0058

Recommended for approval:

VICKIE L. GABIN

SPECIAL MASTER

ACCEPTED:	ALBERTO LANDAVAZO	danazo	2-17-06 DATE
ADDRESS:		ecoach St S.W	
COUNSEL FOR THE DEFENDANT (IF REPRESENTED):			
	· · · · · · · · · · · · · · · · · · ·	DATE	
Bull!	uite 945 North 202		22/15_
21	2 37504	DATE	E ENGINEER:



Stock Pond

Sub-Area Boundary


Section Boundary



Zuni River Basin Hydrographic Survey Subfile Number: ZRB-2-0058 PLSS: S28, T07N, R17W Sheet 1 of 3

# Natural Resources Consulting Engineers, Inc.

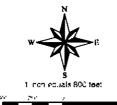
Fort Collins, CO Oakland, CA Asmara, ERITREA Project Manager: L. Niel Allen, P.E., Ph.D.



Stack Pand

Sub-Area Boundary

Section Boundary




Zuni River Basin Hydrographic Survey

Sub-Area 10 Subfile Number: ZRB-2-0058 PLSS: S08, T06N, R17W Sheet 2 of 3



### Natural Resources Consulting Engineers, Inc.

Fort Collins, CO Oakland, CA Asmara, ERITREA Project Manager: L. Niel Allen, P.E., Ph.D.



● Tox

Stock ?

Sub-Area Boundary

Section Boundary



Zuni River Basin Hydrographic Survey Sub-Area 10 Subfile Number: ZRB-2-0058 PLSS: S09, T06N, R17W Sheet 3 of 3

NRCE'

## Natural Resources Consulting Engineers, Inc.

Fort Collins, CO Oakland, CA Asmara, ERITREA
Project Manager: L. Niel Allen, P.E., Ph.D.