IN THE UNITED STATES DISTRICT COURT FOR THE DISTRICT OF NEW MEXICO



DEC 2 3 2005

UNITED STATES OF AMERICA, for Itself and as Trustee for the Zuni Indian Tribe, Navajo Nation and Ramah Band of Navajos and STATE OF NEW MEXICO, ex rel. STATE ENGINEER,

Plaintiffs,

and

ZUNI INDIAN TRIBE, NAVAJO NATION,

Plaintiffs in Intervention,

٧.

STATE OF NEW MEXICO COMMISSIONER OF PUBLIC LANDS, and A & R PRODUCTIONS, et al.,

Defendants.

MATTHEW J. DYKMAN CLERK

No. 01cv00072-BB/DWD/ACE

ZUNI RIVER BASIN ADJUDICATION

Sub-areas 4 and 8


Subfile No: ZRB-1-0059

CONSENT ORDER

The Court, having considered the agreement between the Plaintiffs, the United States of America ("United States") and the State of New Mexico ex rel. State Engineer ("State"), and:

LEWIS MARCHAND AND ETHELENE MARCHAND

("Defendant") concerning the Defendant's right(s) to use the public waters of the Zuni River Stream System, Sub-areas 4 and 8, as set forth below FINDS:





- 1. The Court has jurisdiction over the United States, the State, the Defendant and the subject matter of this suit.
- 2. As evidenced by the parties' signatures below, the United States, the State, and the Defendant are in agreement concerning all elements of the right(s) of the Defendant set forth in paragraph 4 of this Consent Order to divert and use the public waters of the Zuni River Stream System, Sub-areas 4 and 8. This Consent Order and the parties' respective signatures below evidence the entire agreement between the United States, the State, and the Defendant regarding the elements of the water right(s) adjudicated by this Consent Order.
- 3. There is no just reason to delay entry of this Consent Order as a final judgment between the United States, the State, and the Defendant regarding the elements of the claims of the Defendant adjudicated by this Consent Order.
- 4. The right(s) of the Defendant to divert and use the public waters of the Zuni River Stream System, Sub-areas 4 and 8, is as set forth below:

WELL

Map Label:

4B-3-W08

OSE File No:

G 1798

Priority Date:

3/23/1989

Purpose of Use:

DOMESTIC

Well Location:

As shown on Hydrographic Survey Map 4B-3

S. 19 T. 10N R. 13W

13W 1/4, 1/16, 1/64: NW

SW SE

X (ft): 2,596,660

Y (ft): 1,485,940

New Mexico State Plane Coordinate System, West Zone, NAD 1981

Amount of Water (ac-ft): Historical beneficial use not to exceed 0.7 cre-feet per annum;


- 5. Defendant has no right to divert and use the public waters of the Zuni River Stream System, Sub-areas 4 and 8, except as set forth in this Consent Order and other orders entered by this Court in this cause.
- 6. The Defendant, and Defendant's successors, representatives, heirs and assigns, should be enjoined from any diversion or use of the public waters of the Zuni River Stream System. Sub-areas 4 and 8, except in strict accordance with this Consent Order and other orders of the Court in this cause.
- 7. The water right(s) described herein, if any, are adjudicated as between the United States, the State, and the Defendant, subject to the right of any other water right claimant with standing to object prior to the entry of a final decree.

IT IS THEREFORE ORDERED that the right(s) of the Defendant to divert and use the public waters of the Zuni River Stream System, Sub-areas 4 and 8, are adjudicated as set forth herein, as between the United States, the State, and the Defendant. The Defendant, and Defendant's successors, representatives, heirs and assigns, are hereby enjoined from any diversion or use of the public waters of the Zuni River Stream System, Sub-areas 4 and 8, except in strict accordance with this Consent Order and other orders of this Court in this cause. The Court enters this Consent Order as a partial final judgment, binding on the United States, the State, and the Defendant as to the elements of Defendant's water right(s) set forth herein, subject to the right of any other water right claimant with standing to object prior to the entry of a final decree, and subject to the terms of the final decree in this proceeding.

UNITED SIGNALS DISTRICT JUDGE

	ended for approval:		
VICKIE	L. GABIN L. MASTER		
<	Thelene Marchael	and	
ACCEPTED:	LEWIS MARCHAND AND BT		10-23-05 DATE
ADDRESS:	Garnesville F	fre	
	Garnesville F	brida 324	.06
COUNSEL FO	R THE DEFENDANT (IF REP	RESENTED):	
		<u>/0-</u> DATE	23
Balle &	uite 945 North 202	4/17 DATE	05

COUNSEJAFOR THE STATE OF NEW ME	EXICO <i>EX REL</i> . STATE ENGINEER:
EN 8.6/	4/19/05
Special Assistant Attorney General Office of the State Engineer P.O. Box 25102 Santa Fe, NM 87504 (505) 827-6150	DATE










Sub Area Boundary







Hydrographic Survey

Subfile N imber: ZRB-1-0059 PLSS: S19, T10N, R13W Sheet 1 of 1



Natural Resources Consulting Engineers, Inc.

Fort Collins, CO Oakland, CA Asmara, ERITREA Project Man: jer: L. Niel Allen, P.E., Ph.D.