IN THE UNITED STATES DISTRICT COURT FOR THE DISTRICT OF NEW MEXICO

UNITED STATES OF AMERICA, and STATE OF NEW MEXICO, ex rel. STATE ENGINEER.

Plaintiffs,

and

ZUNI INDIAN TRIBE, NAVAJO NATION,

Plaintiffs in Intervention,

v.

A & R PRODUCTIONS, et al.,

Defendants.

No. 01cv00072-BB/WDS

ZUNI RIVER BASIN ADJUDICATION

Subfile No: ZRB-3-0097

ORDER GRANTING DEFAULT JUDGMENT

THIS MATTER is before the Court upon the following Motion for

Default Judgment filed by Plaintiffs United States of America ("United States") and

State of New Mexico ex rel. State Engineer ("State"):

April 14, 2008 Motion for Default Judgment, Document No.1713

The Court, being fully advised, finds that the Plaintiffs' motion is well-taken and should be GRANTED. Upon the record, the Court finds:

- 1. The Court has jurisdiction of the parties and the subject matter herein.
- 2. Each defendant named below has been legally served with process or has waived service of summons.
- 3. Each defendant named below has failed to comply with the applicable procedural and scheduling orders and to appear, answer, or otherwise defend in the

indicated subfile, and is adjudged to be in default.

4. The portions of the Zuni River Basin Adjudication Hydrographic Survey Report for Subarea 7 (January 2006, as amended), prepared by Natural Resources Consulting Engineers, Inc. under contract to the United States, relating to the water rights of each defendant named herein have been introduced into the record and the same are hereby incorporated as the evidentiary basis of the water rights described in the order.

5. The water rights of each defendant named below in the above-styled and captioned civil action are as follows:

STANLEY D. LEWIS

Subfile No: ZRB-3-0097

STOCK POND

Map Label: 7A-1-SP04

Purpose of Use: Livestock

Priority Date: 1/1/1972

Source of Water: Surface Runoff

Point of Diversion: Not Applicable

Amount of Water:

Depth (ft): 3.0

Surface Area (sq.ft): 19,395

Storage Impoundment Volume (ac-ft): 0.801

Pond Location: As shown on Hydrographic Survey Map 7A-1

S. 3 T. 09N R. 16W 1/4, 1/16, 1/64: NE SE NW

X(ft): 2,520,651 **Y(ft):** 1,471,277

New Mexico State Plane Coordinate System, West Zone, NAD 1983

Dam height (if greater than 9 ft):

STOCK POND

Map Label: 7A-1-SP05

Purpose of Use: Livestock

1/1/1972 **Priority Date:**

Source of Water: Surface Runoff

Point of Diversion: Not Applicable

Amount of Water:

Depth (ft): 4.0

Surface Area (sq.ft): 38,248

Storage Impoundment Volume (ac-ft): 2.107

Pond Location: As shown on Hydrographic Survey Map 7A-1

S. 3 1/4, 1/16, 1/64: SE **T.** 09N **R.** 16W NW NE

X(ft): 2,520,434 **Y(ft):** 1,470,366

New Mexico State Plane Coordinate System, West Zone, NAD 1983

Dam height (if greater than 9 ft):

STOCK POND

Map Label: 7A-1-SP06

Purpose of Use: Livestock

Priority Date: 1/1/1972

Source of Water: Surface Runoff

Point of Diversion: Not Applicable

Amount of Water:

Depth (ft): 2.0

Surface Area (sq.ft): 9,192

Storage Impoundment Volume (ac-ft): 0.253

Pond Location: As shown on Hydrographic Survey Map 7A-1

S. 9 **T.** 09N **R.** 16W **1/4, 1/16, 1/64:** SW SE SW

X(ft): 2,512,526 **Y(ft):** 1,463,252

New Mexico State Plane Coordinate System, West Zone, NAD 1983

Dam height (if greater than 9 ft):

WELL

Map Label: 7A-1-W02

OSE File No: None

Priority Date: 1/1/1960

Purpose of Use: LIVESTOCK

Well Location: As shown on Hydrographic Survey Map 7A-1

S. 3 **T.** 09N **R.** 16W 1/4, 1/16, 1/64: SE NW SW

X (ft): 2,519,778 **Y** (ft): 1,469,936

New Mexico State Plane Coordinate System, West Zone, NAD 1983

Amount of Water (ac-ft per annum): 0.672

WHEREFORE IT IS HEREBY ORDERED AND ADJUDGED that the water rights of each defendant named above are as set forth herein, subject to the right of any other water rights claimant with standing to object prior to the entry of a final decree.

IT IS FURTHER ORDERED that each defendant named herein, and his or her successors, representatives, heirs and assigns, are HEREBY ENJOINED from

any diversion or use of the waters of the Zuni River Stream System, except in strict accordance with this order or other orders of this Court in this civil action.

BRUCE D. BLACK

Brue D Blac

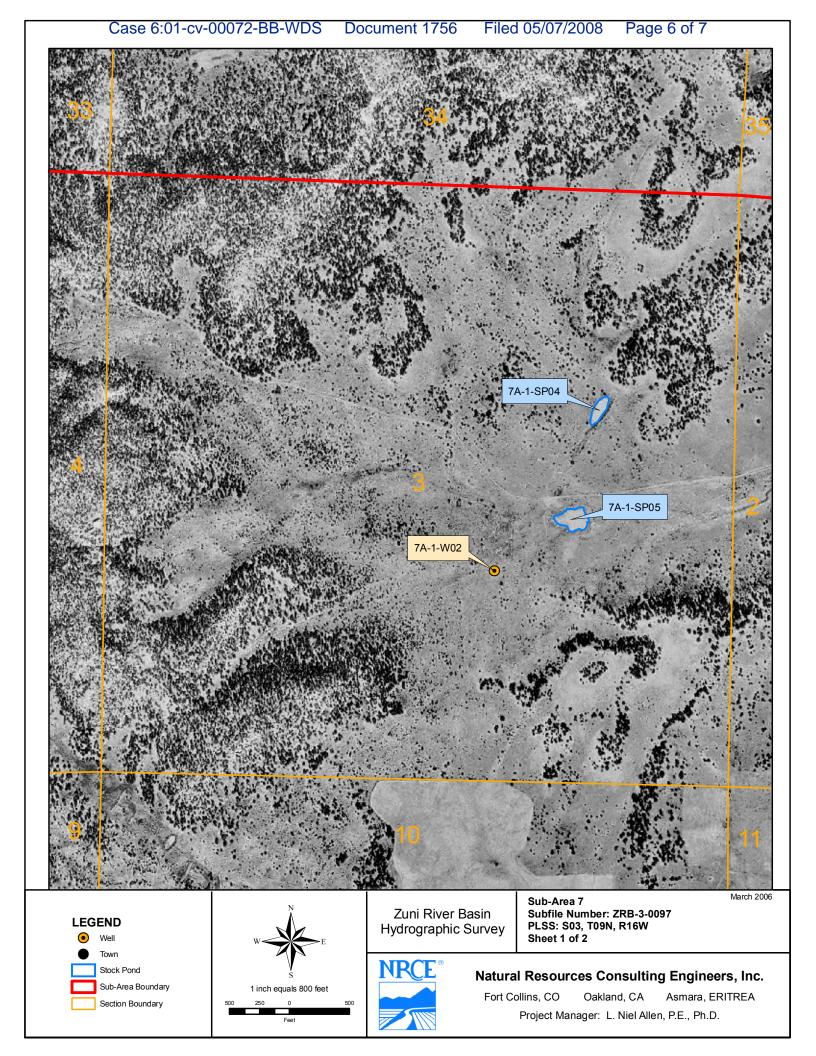
UNITED STATES DISTRICT JUDGE

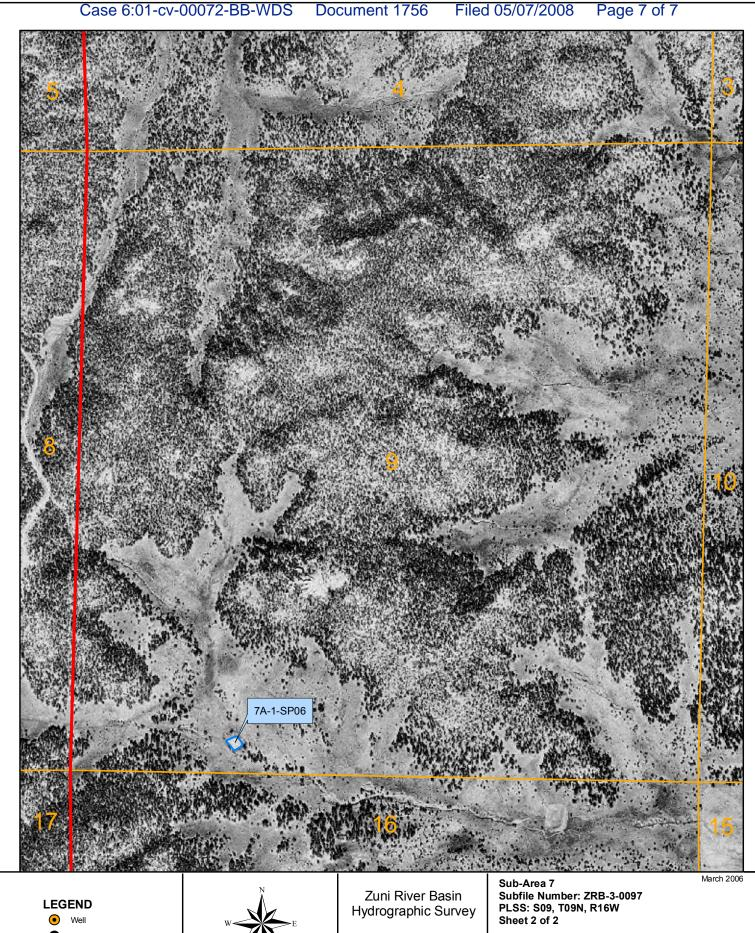
Recommended for approval:

VICKIE L. GABIN

Vichie L. Gasin

SPECIAL MASTER










Stock Pond

Sub-Area Boundary Section Boundary



Natural Resources Consulting Engineers, Inc.

Fort Collins, CO Oakland, CA Asmara, ERITREA Project Manager: L. Niel Allen, P.E., Ph.D.